

CATALIS GIS (aka Webmap)

COUNTY OF WETASKIWIN NO. 10



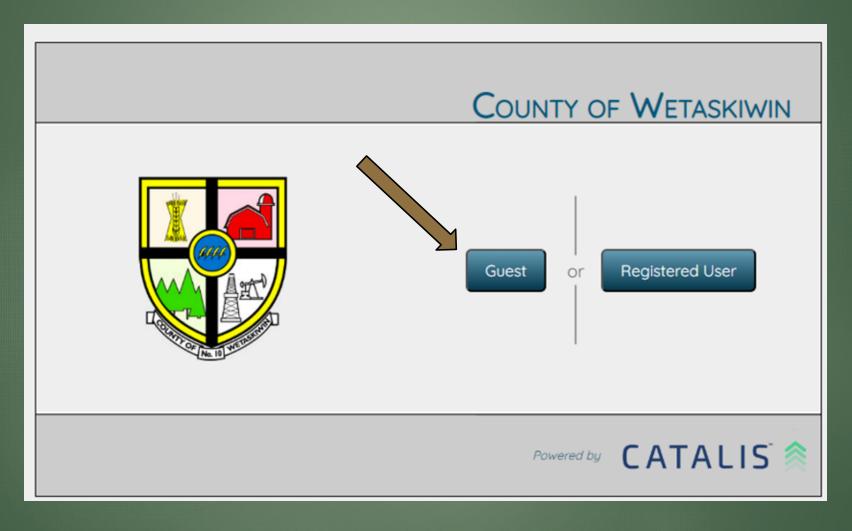
Slide Number:

- 3) Logging into Catalis GIS
- 4) Map Tools
- 5) Map Zoom/Pan Tools
- 6) Legend Tab
- 7) Legend Tab Thematic
- 8) Searches Tab
- 9) Long Legal Land Search
- 10) Long Legal Map
- 11) Short Legal Land Search
- 12) Short Legal Map
- 13) Address Search
- 14) Subdivision Search
- 15) Transportation (Road) Search
- 16) Election & Division Navigation
- 17) Map Points
- 18) Map Points Map
- 19) Aerial Image
- 20) Measuring Tool
- 21) Property Information

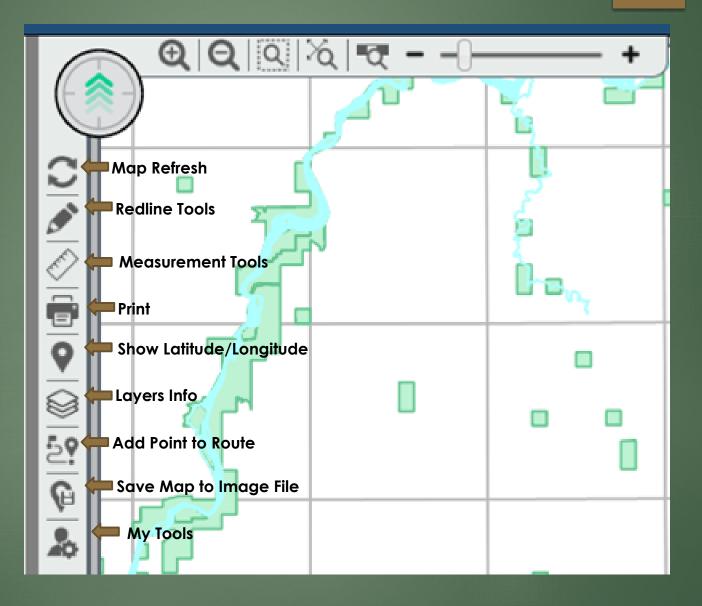
Logging into Catalis GIS

3

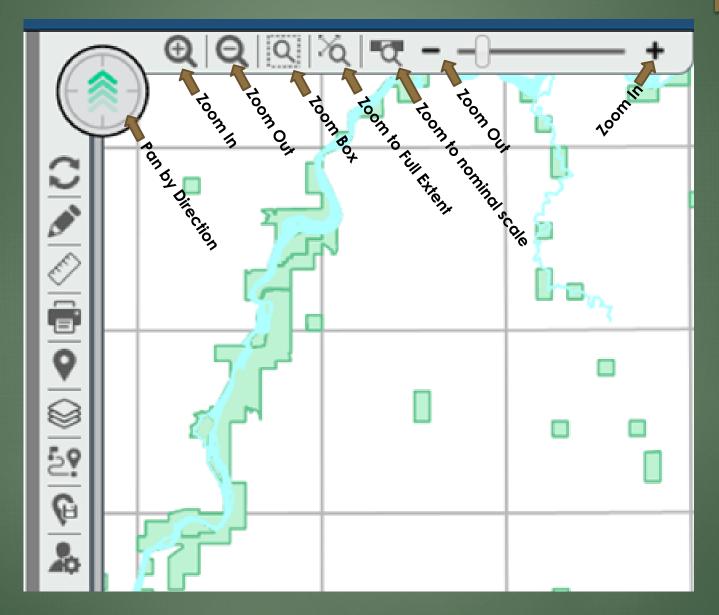
https://app.munisight.com/CountyofWetaskiwin



Map Tools



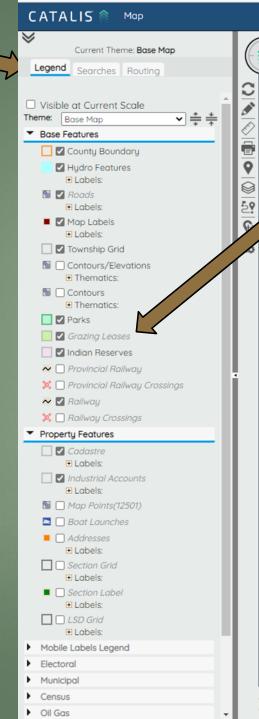
Map Zoom/Pan Tools



5

By default, the Legend Tab is selected. This is where you will turn on and off the layers that you would like visible on the map. For Example: Owner Names, Road Names, Legal Land Descriptions, Speed Limit, etc.

Once layers are turned on, they will stay on even after you exit the map. The next time you log in the layers will be the same as the last time you logged in.



If a feature is "grayed" out that means it will not show at the current scale (see bottom right of screen for what your current scale is at) (hovering over feature will tell you what scale you need to be at)

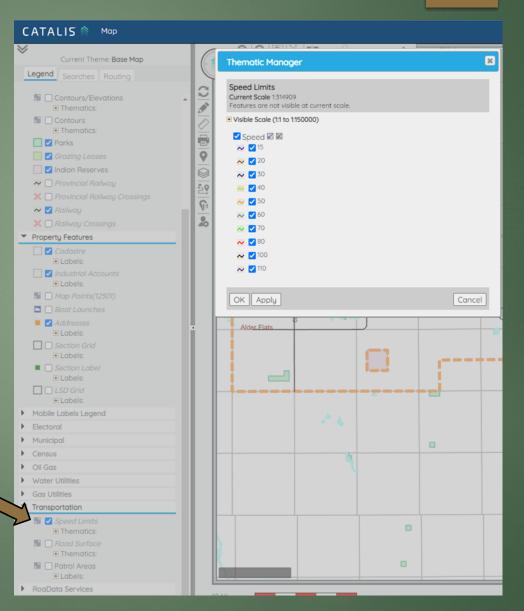
6



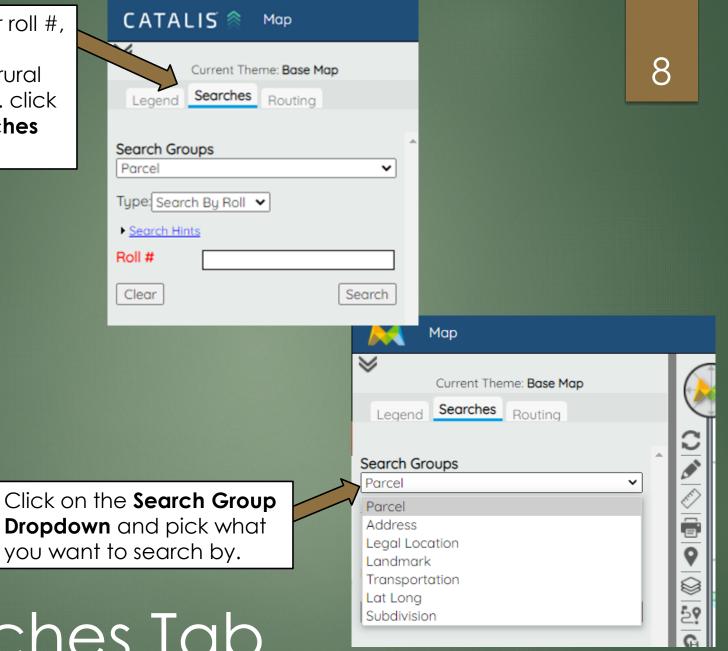
Legend Tab

Legend Tab (Thematic)

You can manipulate what is shown on map by clicking on the thematic beside each feature. For example: Transportation...you can choose what Speed Zones you would like to see shown on map (only 50 km/hr, etc)



To search for roll #, legal land description, rural address, etc. click on the **Searches Tab**.



Searches Tab

Long Legal Land Search

Drop down each section to pick number: Example: NW-11-45-23-4 Meridian = 4Range = 23Township = 45Section = 11Part Section or LSD = NW

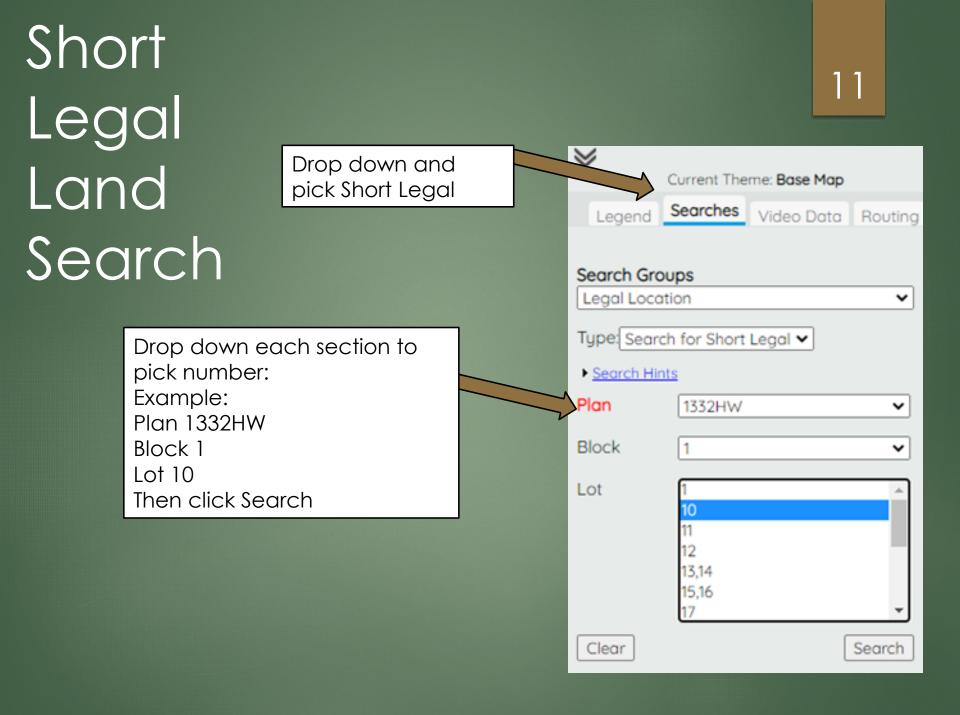
Then click Search

			9
	CATAL	IS 🖄 Map	
Default Legal search is Long Legal		Current Theme: Base	Мар
	Legend	Searches Routing	2
	Search Grou		
	Type: Search	n for Long Legal 🗸	
to	▶ <u>Sea</u> Search Search	for Long Legal for Short Legal	
×	Meridian	- None -	~
	Range		~
	Township		~
	Section		~
	Part Section		~
	Clear		Search

Long Legal Map

	-
NW-11-45-23-W4	
Search will zoom to quarter section that includes property you searched.	
 451033 SW-11-45-23-W4	

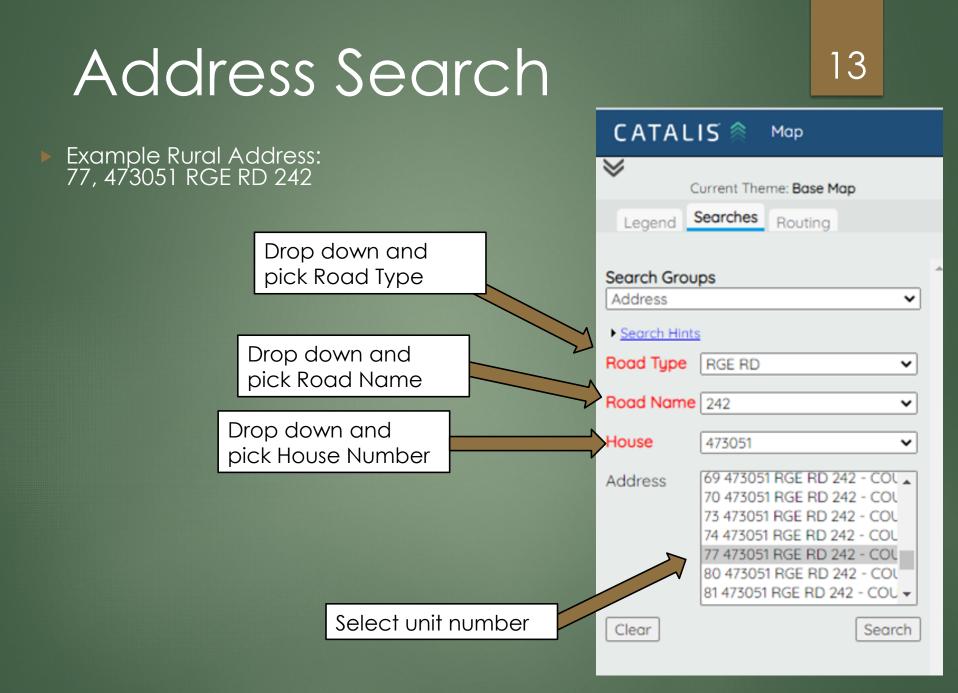
10

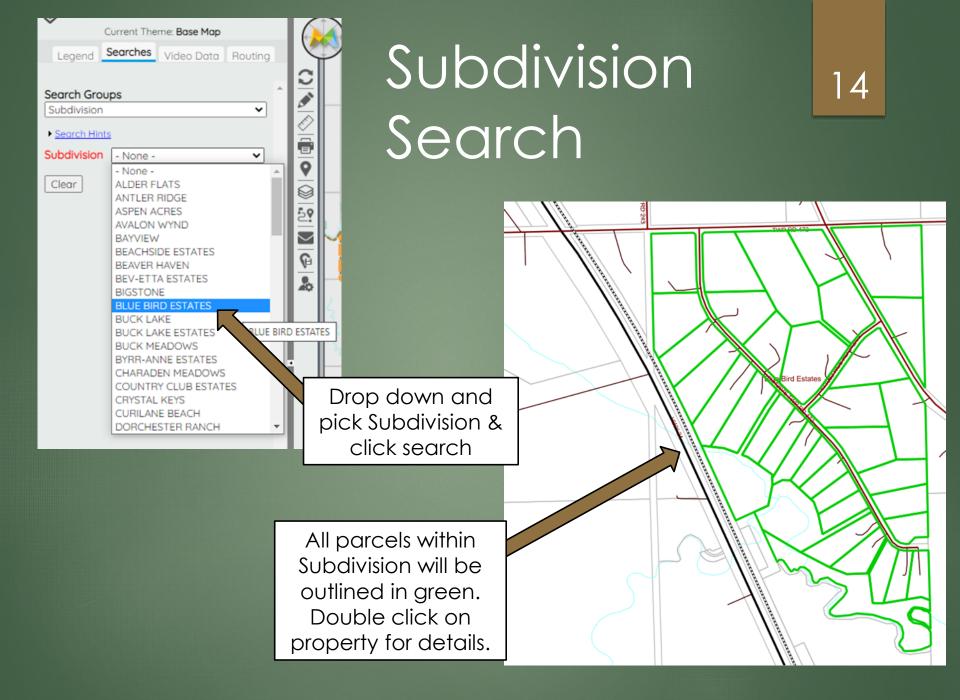


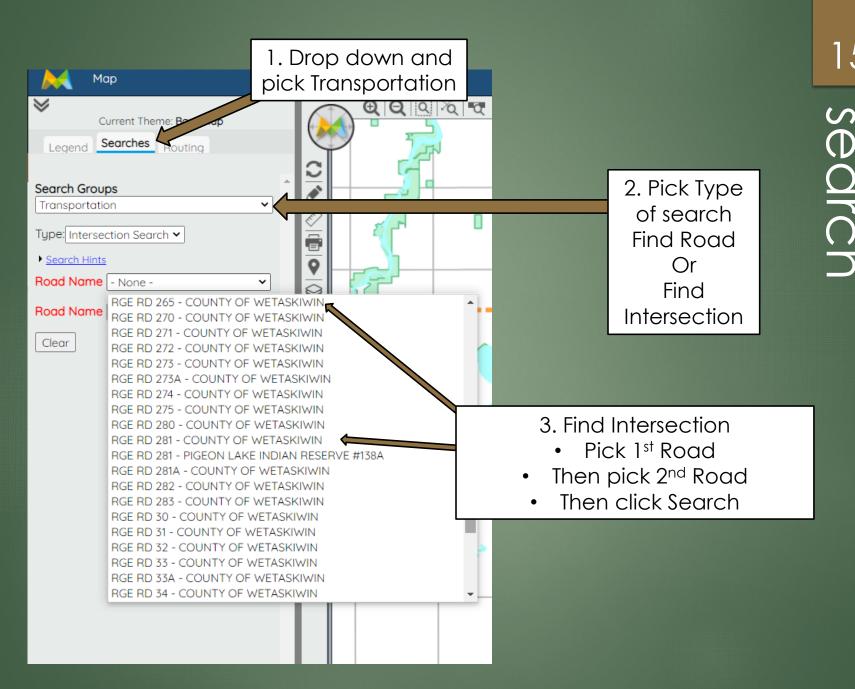
Short Legal Map





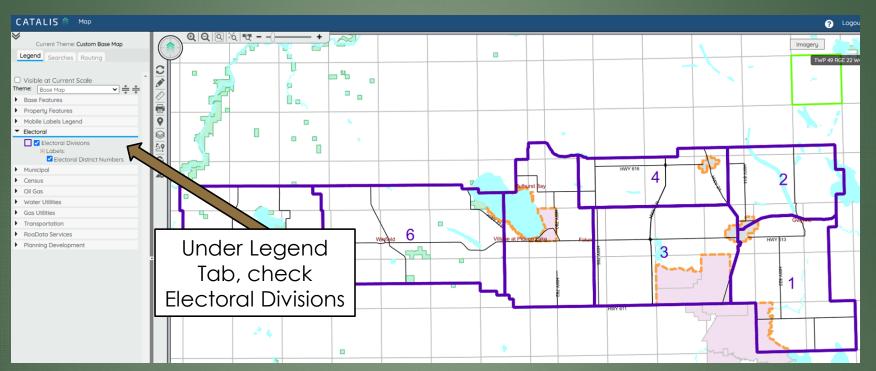






15 tion (Roa

ELECTON & DIVISION NAVIGATION



If you click on an election ward this information will display

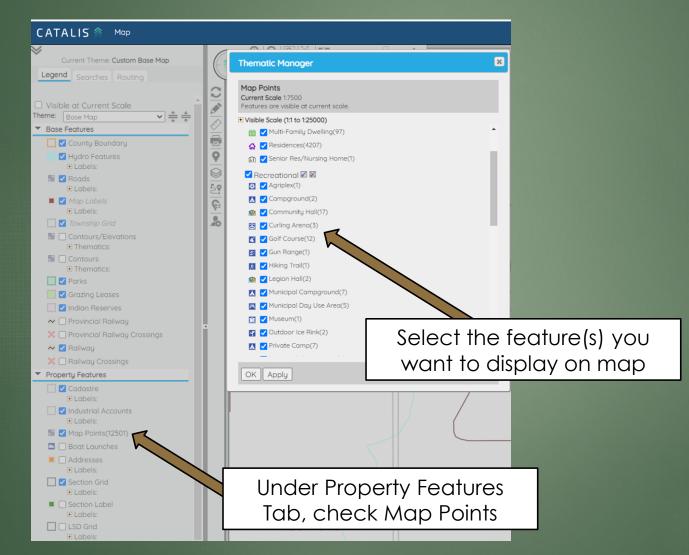


16

 \times

MAP POINTS (campgrounds, community halls etc.)

17



MAP POINTS MAP

18

Click on the map icon and	b

information regarding the map point will display

🙈 Map Poi	ints - Google Chrome			×	
	~	n/Content/Site/DataManagement.aspx?siteId=1&featureNam	e-Man	-	
app.n	runsign.com/countyorwetaskiwi		e=imap		
		Map Points			
	Map Description	Municipal Campground	E	•	
	Roll	343000			461
	Model Type Description			5	
	Quality Code				
	Quality Description				
	Structure Description				
	Structure Code				
	Effective Year				
	Replacement Cost New / Sq. Ft.				
	Assessment / Sq.Ft.				
	Floor Area				
	Description	Twin Lakes Park			
	Address	461034 B Rge Rd 33 A			
	Subdivision Description				
	Subdivision Code				
	Quality Adjustment				
	Model Type Code				
	Grouping				
	Residential Occupied	No			
	Map Code				
	Latitude	52.9517990763			
	Longitude	-114.3656678996			

Map points only visible at 1:25,000 scale

Aerial Image





Select Imagery and check the box beside "2021 Images" to get the most up to date areal view of your property.

Measuring Tool





Property Information

Annual Taxes

Primary Year Built

Tax Year

\$41.83 2022

N/A

	Cadastre - Go	oogle Chrome	-		×
	app.munisight.com/CountyofWetaskiwin/Content/Site/DataManagement.aspx?siteId=1&featureName=Cadastre_Public&keys=%			/b"ld"%3	a"
			Cadastre		
	-	Roll	111603		⊞
When you click on		Provincial Linc Number	36337517		
-		Rural Legal	NE-9-46-24-4		
a property a pop-		Urban Legal	1424555 1 2		
up window will		Address	243019A HWY 13		
		Parcel Area	18.78 Acres		
appear that shows		Subdivision			
		Zoning Code	<u>DC</u>		
you information		Zoning Description	Direct Control		
about that property		Electoral Area	Division 3		
		Has Structures	True		
such as roll number,		Residential Occupied	False		
		Description			
address, parcel		Non-Standard Description	County Office & Shop Site		
area, zoning, tax					
U U U U U U U U U U U U U U U U U U U	-				
and assessment	Taxes	Assessment Developmer	nt Permits		
information	Roll	111603			
	Total Ass	sessment \$1,960.00			
	Assessm	ent Year 2023			